

30 June 2022

The Manager Market Announcements Office Level 40, Central Park 152-158 St Georges Terrace PERTH WA 6000

AVIRA RESOURCES LIMITED

OPERATIONAL UPDATE

Avira Resources Limited (ASX:AVW) (**Avira** or the **Company**) is pleased to provide an operational update on both its recent reconnaissance field trip to the Yule River Lithium project undertaken in March 2022 and its planned Paterson Range Electro-magnetic survey to be completed in July 2022.

YULE RIVER LITHIUM PROJECT

The recently completed work program was focussed on determining the prospectivity of non-magnetic signatures observed in open-source government data and outcrops identified with aerial imagery (Refer ASX release 24 March 2022). Please refer to section 1 and section 2 of the JORC table for further details.

The Yule River Project is situated approximately 120km by road south of Port Hedland, accessed by the Great Northern Hwy, approximately 5km from the Wodgina Lithium Deposit (ALB/MIN: 259.2 Mt @ 1.17% Li₂O) and ~30km from the Pilgangoora Lithium Deposit (PLS: 223.2Mt @ 1.27% Li₂O) with numerous Li-Ta-Sn deposits located within a 130km radius with other major projects including the Marble Bar (Li) Deposit and the Tabba Tabba (Ta) Deposit (Refer ASX release 16 February 2022).

This region is considered to be a Lithium hotspot with neighbouring significant landholders in the region including ALB (Albemarle), PLS (Pilbara Minerals Ltd), FMG (Fortescue Metals Group Ltd) & ESS (Essential Metals Ltd) (Figure 1).

The project area consists of 3-blocks covering an area of 9.5km² hosting hosts the same rock types as the Wodgina Lithium Deposit and is along-strike from numerous MINEDEX Li-Ta prospects and occurrences.



Element	Ве	Cs	Li2O	Nb	Rb	Sn	Та
UNITS	ppm	ppm	%	ppm	ppm	ppm	ppm
DETECTION	0.05	0.05	0.1	0.01	0.05	0.1	0.01
METHOD	4 Acid Mass Spectrometry						
Sample No							
YR002	3.99	0.99	0.00	28.18	45.28	7.5	4.71
YR003	14.23	18	0.02	34.66	198.58	61.8	12.7
YR004	7.82	24.15	0.01	11.86	733.78	12.2	4.31
YR005	8.05	51.13	0.08	137.13	2557.4	444.6	31.31
YR006	5.2	13.24	0.01	60.85	428.31	14.2	12.68
YR007	3.6	6.83	0.01	38.17	370.99	27.3	5.35
YR008	67.97	22.47	0.03	61.9	602.16	79.4	39.86
YR009	40.23	84.32	0.14	118.61	3382.4	241	32.76
YR010	6.61	19.8	0.03	88.48	200.99	45.6	19.43
YR011	6.24	35.61	0.05	120.86	906.24	135.6	17.72
YR012	44.58	352.62	1.73	119.14	5621.6	125.9	97.93
YR013	53.99	383.64	1.61	88.02	7468.4	220.7	83.48
YR015	2.26	15.75	0.03	10.25	549.95	7.6	3.44
YR016	2.21	12.98	0.01	13.27	491.02	9.8	2.09
YR017	10.28	3.19	0.00	16.78	104.26	1.8	9.88
YR018	2.75	6.48	0.01	20.24	235.3	14.5	1.8
YR019	3.67	8.87	0.00	25.45	353.09	8.9	5.14

Table 1 – Yule River Rock Chip Assays

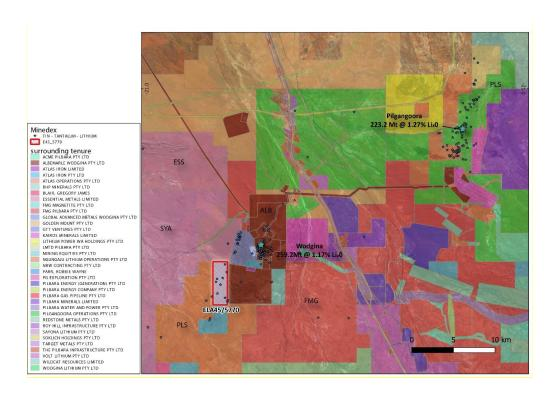


Figure 1. Samples Locations of the Yule River Project and prospect locations



Prospective zones were checked by accessing the western side of the tenement using 4x4 vehicles; the more rugged areas were targeted using drone reconnaissance, followed by 4x4 and foot-based traverses.

The prospective thicker pegmatites were found to dip moderately to the south-southwest (south dipping pegmatites) and are 5-12m true thickness. Other narrower pegmatites dip steeply and parallel the NNE strike of the basalt host. Both pegmatite orientations show signs of fractionation from a granitic source which is inferred to occur to the west or underneath the project at depth.

Adjacent tenure to the east has been drilled into by the Wodgina tenement holders and targets the tantalite and lepidolite bearing dyke swarms that trend into the Yule River Project. The highest anomalism for areas sampled was the area previously identified by Metalicity at Stannum.





Figure 2. Thick south dipping pegmatite bodies located within the tenement package.

The thick, parallel, and shallow dipping nature of the south dipping pegmatites makes them an attractive exploration target (Figure 2).

Further samples from these units with anomalous Li2O values are considered to be consistent with lithium bearing micas ie: zinnwaldite concentrations in less evolved simple pegmatites. Elevated Niobium and Beryllium suggests that overall, the pegmatites are generally too close to source to be in the prospective spodumene bearing zone.





Figure 3. Muscovite, Zinnwaldite and contrasting Grey Lepidolite up to 15% by volume in Pegmatite Samples

Rock chips contained varying amounts of lithium mica; primarily lepidolite and possible zinnwaldite (Figure 3). The absence of spodumene in the dykes has been confirmed by assay and downgrades these targets.

The steep, narrower pegmatites were found to be lepidolite bearing (Figure 3 sample YR12 showing darker mica) and have high rubidium values consistent with this interpretation. Peak Li2O values were 1.73 and 1.61% were identified in these samples YR12 and YR13 respectively.

Whilst this is a strongly mineralised target, the width, orientation, mineral type and proximity to the tenement boundary drill testing is not currently being considered.

MOUNT MACPHERSON COPPER GOLD PROJECT (PATERSON RANGE)

As planned some 12 months ago Avira have engaged Southern Geoscience Consultants (SCG) to complete a moving electromagnetic (MLETM) survey on our Mt MacPherson project located near Telfer in W.A. over the first half of July 2021 (Figure 4).

The detail of the program includes approximately 17km of moving loop MLETM lines to completed over a target area previously identified by airborne magnetics. The EM station spacings are planned to be 200m with 100m infills where necessary.



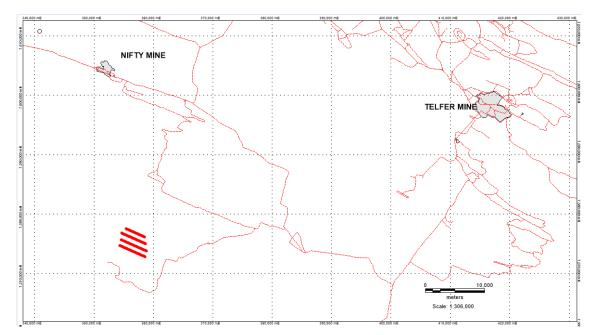


Figure 4. Map of the Mount Macpherson location showing location access and the proposed VTEM lines in Red.

SGC have been contracted to provide;

- Survey planning based on supplied targeting information
- The MLTEM crew and associated equipment to perform the surveys.
- MLTEM modelling on any anomalies detected in the survey.
- A logistics, processing, and modelling / interpretation report to
- Final digital products including, located data, modelling (3D DXFs) and PDF reporting

Preliminary survey planning has been completed with the planned use of 200x200m loops sufficient to cover any expected anomalies.

Survey type	TEM moving loop	
Transmitter	DRTX	
Tx loop	200m x 200m single turn	
Tx frequency	0,5 to 1 Hz	
Power source	80V LiFePO4 Batteries	
Receiver	SMARTem Geophysical Receiver	
Sample Frequency	120 Khz	
Sensor	Induction Coil	
Receiver configuration	In loop / Coincident loop	
Number of readings	At least 2 repeatable readings per station	

Table 2: MLTEM survey specifications



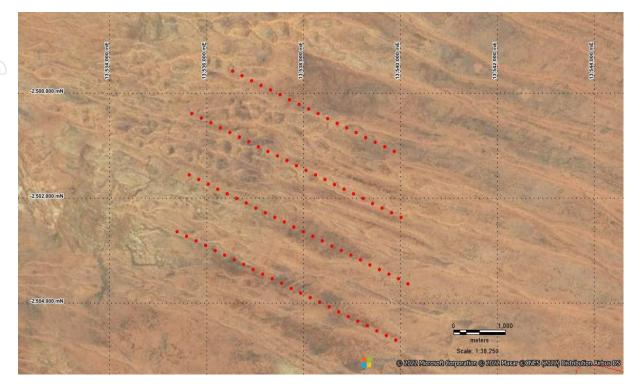


Figure 5. MLTEM RX loop planning Background image.

-ENDS-

For, and on behalf of, the Board of the Company, and authorised for release David Deloub

Executive Director

Avira Resources Limited

Shareholders and other interested parties can speak to Mr Sonu Cheema if they have any queries in relation to this announcement: +618 6489 1600.

About Avira Resources Limited

Avira Resources (AVW)is an ASX listed mining exploration company. In addition to the Wyloo Project tenement exploration licence applications located in the Ashburton Basin, the Company holds two tenement packages within the Paterson Range province which is host to a number of substantial gold, copper and manganese mines and deposits, including the Telfer gold-copper mine. The Avira projects are situated in the Yeneena basin sedimentary rock formation that hosts both the Nifty and Maroochydore copper deposits and the Woodie Woodie Manganese mine.

Forward looking statements

This announcement contains forward-looking statements which are identified by words such as 'may', 'could', 'believes', 'estimates', 'targets', 'expects', or 'intends' and other similar words that involve risks and uncertainties. These statements are based on an assessment of present economic and operating conditions, and on a number of assumptions regarding future events and actions that, as at the date of this announcement, are expected to take place. Such forward-looking statements does not guarantee future performance and involve known and unknown risks, uncertainties, assumptions and other important factors, many of which are beyond the control of the Company, the directors and our management. We cannot and do not give any assurance that the results, performance or achievements expressed or implied by the forward-looking statements contained in this prospectus will actually occur and investors are cautioned not to place undue reliance on these forward-looking statements. We have no intention to update or revise forward-looking statements, or to publish prospective financial information in the future, regardless of whether new information, future events or any other factors affect the information contained in this announcement, except where required by law. These forward looking statements are subject to various risk factors that could cause our actual results to differ materially from the results expressed or anticipated in these statements.



Competent Persons Statement

The information in this announcement that relates to Exploration Results is based on and fairly represents information and supporting documentation prepared by Mr John McDougall. Mr McDougall is a consultant geologist for AVW and a member of the AIG. Mr McDougall has sufficient experience relevant to the styles of mineralisation and types of deposits which are covered in this announcement and to the activity which they are undertaking to qualify as a Competent Person as defined in the 2012 edition of the 'Australasian Code for Reporting of Exploration Results, Mineral Resources and Ore Reserves' ("JORC Code"). Mr McDougall consents to the inclusion in this announcement of the matters based on his information in the form and context in which it appears.

JORC CODE, 2012 EDITION - TABLE 1

Section 1 sampling techniques and data

(Criteria in this section apply to all succeeding sections.)

Criteria	JORC Code explanation	Commentary
Sampling techniques	 Nature and quality of sampling (e.g. cut channels, random chips, or specific specialised industry standard measurement tools appropriate to the minerals under investigation, such as down hole gamma sondes, or handheld XRF instruments, etc). These examples should not be taken as limiting the broad meaning of sampling. Include reference to measures taken to ensure sample representivity and the appropriate calibration of any measurement tools or systems used. Aspects of the determination of mineralisation that are Material to the Public Report. In cases where 'industry standard' work has been done this would be relatively simple (e.g. 'reverse circulation drilling was used to obtain 1 m samples from which 3 kg was pulverised to produce a 30 g charge for fire assay'). In other cases, more explanation may be required, such as where there is coarse gold that has inherent sampling problems. Unusual commodities or mineralisation types (e.g. submarine nodules) may warrant disclosure of detailed information. 	Historic Rock chips are logged as grab and composite samples within WAMEX report A115322 Annual Technical Report E45_4677 Nov2017, only 3 of the anomalous Lithium bearing samples were grab samples with highest grade sample a composite. Stannum rock chip is a grab sample highlight form Mindex. RC drilling results are a split from 1m downhole samples. Grab and composite samples of rock chip were taken from outcrop by hammer
Drilling techniques	Drill type (e.g. core, reverse circulation, openhole hammer, rotary air blast, auger, Bangka, sonic, etc) and details (e.g. core diameter, triple or standard tube, depth of diamond tails, face-sampling bit or other type, whether core is oriented and if so, by what method, etc).	RC drilling by previous explorers
Drill sample recovery	 Method of recording and assessing core and chip sample recoveries and results assessed. Measures taken to maximise sample recovery and ensure representative nature of the samples. Whether a relationship exists between sample recovery and grade and whether sample bias may have occurred due to preferential loss/gain of fine/coarse material. 	No discrepancies reported in recovery through the pegmatite host
Logging	 Whether core and chip samples have been geologically and geotechnically logged to a level of detail to support appropriate Mineral Resource estimation, mining studies and metallurgical studies. Whether logging is qualitative or quantitative in nature. Core (or costean, channel, etc) 	All chips were geologically logged and files are available with report A11532. Lithium anomalism was assigned to logged lepidolite (a lithium bearing mica)



	Commentary
 photography. The total length and percentage of the relevant intersections logged. 	
 If core, whether cut or sawn and whether quarter, half or all core taken. If non-core, whether riffled, tube sampled, rotary split, etc and whether sampled wet or dry. For all sample types, the nature, quality and appropriateness of the sample preparation technique. Quality control procedures adopted for all subsampling stages to maximise representivity of samples. Measures taken to ensure that the sampling is representative of the in-situ material collected, including for instance results for field duplicate/second-half sampling. Whether sample sizes are appropriate to the grain size of the material being sampled. 	Sub sampling and size was appropriate to the style of mineralisation for historic sampling. Areas of Zinnwaldite were selectively grab sampled to assess whether the historic lithium anomalism was contained in this mica. Areas of lepidolite mineralisation were composite or representatively grab sampled.
 The nature, quality and appropriateness of the assaying and laboratory procedures used and whether the technique is considered partial or total. For geophysical tools, spectrometers, handheld XRF instruments, etc, the parameters used in determining the analysis including instrument make and model, reading times, calibrations factors applied and their derivation, etc. Nature of quality control procedures adopted (e.g. standards, blanks, duplicates, external laboratory checks) and whether acceptable levels of accuracy (i.e. lack of bias) and precision have been established. 	Assay techniques for Li and reporting of Li2O is appropriate to the mineralisation style. No assay QC is presented in A115322
 The verification of significant intersections by either independent or alternative company personnel. The use of twinned holes. Documentation of primary data, data entry procedures, data verification, data storage (physical and electronic) protocols. Discuss any adjustment to assay data. 	No adjustment has been made to historical data
 Accuracy and quality of surveys used to locate drill holes (collar and down-hole surveys), trenches, mine workings and other locations used in Mineral Resource estimation. Specification of the grid system used. Quality and adequacy of topographic control. Data spacing for reporting of Exploration Results. Whether the data spacing and distribution is sufficient to establish the degree of geological and grade continuity appropriate for the Mineral Poscurso and Ore Resource estimation. 	Data is in MGA94 Zone 50. Historic rock chip and collar locations collected by handheld GPS Rock chip sampling is not systematic; however, some anomalous areas are spatially distant to drilling. New rock chips have been collected and no resource is being applied.
	 If core, whether cut or sawn and whether quarter, half or all core taken. If non-core, whether riffled, tube sampled, rotary split, etc and whether sampled wet or dry. For all sample types, the nature, quality and appropriateness of the sample preparation technique. Quality control procedures adopted for all subsampling stages to maximise representivity of samples. Measures taken to ensure that the sampling is representative of the in-situ material collected, including for instance results for field duplicate/second-half sampling. Whether sample sizes are appropriate to the grain size of the material being sampled. The nature, quality and appropriateness of the assaying and laboratory procedures used and whether the technique is considered partial or total. For geophysical tools, spectrometers, handheld XRF instruments, etc, the parameters used in determining the analysis including instrument make and model, reading times, calibrations factors applied and their derivation, etc. Nature of quality control procedures adopted (e.g. standards, blanks, duplicates, external laboratory checks) and whether acceptable levels of accuracy (i.e. lack of bias) and precision have been established. The verification of significant intersections by either independent or alternative company personnel. The use of twinned holes. Documentation of primary data, data entry procedures, data verification, data storage (physical and electronic) protocols. Discuss any adjustment to assay data. Accuracy and quality of surveys used to locate drill holes (collar and down-hole surveys), trenches, mine workings and other locations used in Mineral Resource estimation. Specification of the grid system used. Quality and adequacy of topographic control. Data spacing for reporting of Exploration Results. Whether the data spacing and distribution is sufficient to establish the degree of geo



Criteria	JORC Code explanation		Commentary		
	Whether sample com applied.	positing has been			
Orientation of data in relation to geological structure	Whether the orientation unbiased sampling of potential the extent to which this the deposit type. If the relationship be orientation and the mineralised structures is introduced a sampling assessed and reported if	ossible structures and is known, considering etween the drilling orientation of key considered to have bias, this should be	Drill thicknesses are interpreted as near true thickness on historical sections (shallow dipping pegmatite).		
Sample security	The measures taken to er	nsure sample security.	Samples were delivered directly to the commercial laboratory.		
Audits or reviews	The results of any audits of techniques and data.	or reviews of sampling	Only check samples completed by the laboratory.		

Section 2 Reporting of Exploration Results

JORC Code explanation	Commentary
Type, reference name/number, location and ownership including agreements or material issues with third parties such as joint ventures, partnerships, overriding royalties, native title interests, historical sites, wilderness or national park and environmental settings.	ELA45/5770 is under option by Avira and described in the body text.
 The security of the tenure held at the time of reporting along with any known impediments to obtaining a licence to operate in the area. 	
Acknowledgment and appraisal of exploration by other parties.	Several other surveys have been undertake for Tantalum mineralisation; however the are not directly relevant to the lithiu prospectivity. Lithium was not assayed le explorers prior to Metalicity's work A115322
	 Type, reference name/number, location and ownership including agreements or material issues with third parties such as joint ventures, partnerships, overriding royalties, native title interests, historical sites, wilderness or national park and environmental settings. The security of the tenure held at the time of reporting along with any known impediments to obtaining a licence to operate in the area. Acknowledgment and appraisal of



Criteria	JORC Code explanation	Commentary
Geology	Deposit type, geological setting and style of mineralisation.	Lithium mineralisation in LCT Pegmatites as Lepidolite and Zinnwaldite.
Drill hole Information	 A summary of all information material to the understanding of the exploration results including a tabulation of the following information for all Material drill holes: easting and northing of the drill hole collar elevation or RL (Reduced Level – elevation above sea level in metres) of the drill hole collar dip and azimuth of the hole down hole length and interception depth hole length. If the exclusion of this information is justified on the basis that the information is not Material and this exclusion does not detract from the understanding of the report, the Competent Person should clearly explain why this is the case. 	See ASX Report 16th Feb 2022 for locations on historic drilling. Drilling at Stannum for Ta were 50-80m holes. The drilling at Tria, Vun and Duus prospects were 50-130m total depth.
Data aggregation methods	 In reporting Exploration Results, weighting averaging techniques, maximum and/or minimum grade truncations (e.g. cutting of high grades) and cut-off grades are usually Material and should be stated. Where aggregate intercepts incorporate short lengths of high grade results and longer lengths of low grade results, the procedure used for such aggregation should be stated and some typical examples of such aggregations should be shown in detail. The assumptions used for any reporting of metal equivalent values should be clearly stated. 	No data aggregation bias in historic - 1m RC samples
Relationship between mineralisation widths and intercept lengths	 These relationships are particularly important in the reporting of Exploration Results. If the geometry of the mineralisation with respect to the drill hole angle is known, its nature should be reported. If it is not known and only the down hole lengths are reported, there should be a clear statement to this effect (e.g. 'down hole length, true width not known'). 	Vertical holes in flat dipping pegmatites Estimates of true thickness are made on the basis of sill or dyke dip in the field.
Diagrams	Appropriate maps and sections (with scales) and tabulations of intercepts should be included for any significant discovery being reported These should include, but not be limited to a plan view of drill hole collar locations and appropriate sectional views.	No new discovery, collars in ASX Report 16th Feb 2022. Historic rock chips show lithiun anomalism, and lepidolite has been identified in drilling. Some of the south dipping pegmatites have lepidolite and some have zinnwaldite.



	Criteria	eria JORC Code explanation		Commentary	
	Balanced reporting	•	Where comprehensive reporting of all Exploration Results is not practicable, representative reporting of both low and high grades and/or widths should be practiced to avoid misleading reporting of Exploration Results.	All Li ranges reported in Table 1	
-	Other substantive exploration data	•	Other exploration data, if meaningful and material, should be reported including (but not limited to): geological observations; geophysical survey results; geochemical survey results; bulk samples – size and method of treatment; metallurgical test results; bulk density, groundwater, geotechnical and rock characteristics; potential deleterious or contaminating substances.	Previous assessment of Hymap data and geochemical sampling for Sn, Ta has occurred.	
***	Further work	•	The nature and scale of planned further work (e.g. tests for lateral extensions or depth extensions or large-scale step-out drilling). Diagrams clearly highlighting the areas of possible extensions, including the main geological interpretations and future drilling areas, provided this information is not commercially sensitive.	No further work currently planned for this project.	